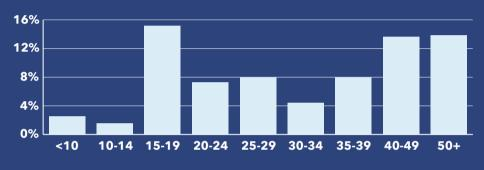
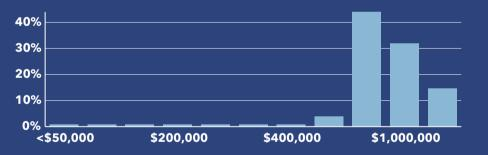
COMMUNITY PROFILE DEL AIRE

4,347	-2.03%	2.49	86.0	37.1	\$110,562	\$762,034	\$204,902	21.5%	64.8%	13.8%
Population Total	Population Growth	Average HH Size		Median Age	Median HH Income	Median Home Value	Median Net Worth	Age <18	Age 18-64	Age 65+

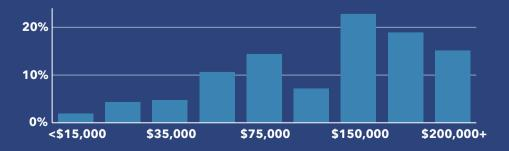
Mortgage as Percent of Salary




Home Value



Household Income





12.9%

Services

🔵 < 9th Grade

🔵 HS Diploma

Some College

Bach Degree

N

GI GI

As

🕒 Gi





12.0% Blue Collar

75.1% White Collar

Home Ownership Housing: Year Built 57.7% > <1939 1940-49 0 1950-59 ● Own ● Rent 1960-69 1980-89 1970-79 1990-99 2000-09 2010-19 ● ≥ 2020 **Educational Attainment Commute Time: Minutes**

● < 5	5-9	0-14
• 15-19	• 20-24	• 25-29

Diploma	🥏 < 5	5-9	10
D	🔵 15-19	020-24	• 2
soc Degree	930-34	935-39	• 40
ad Degree	0 45-59	60-89	90

Source Esri, ACS, Esri. Esri forecasts for 2022, 2017-2021, 2027.

THE SCIENCE OF WHER

Dots show comparison to 06037 (Los Angeles County)

)-44